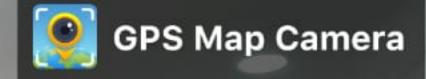
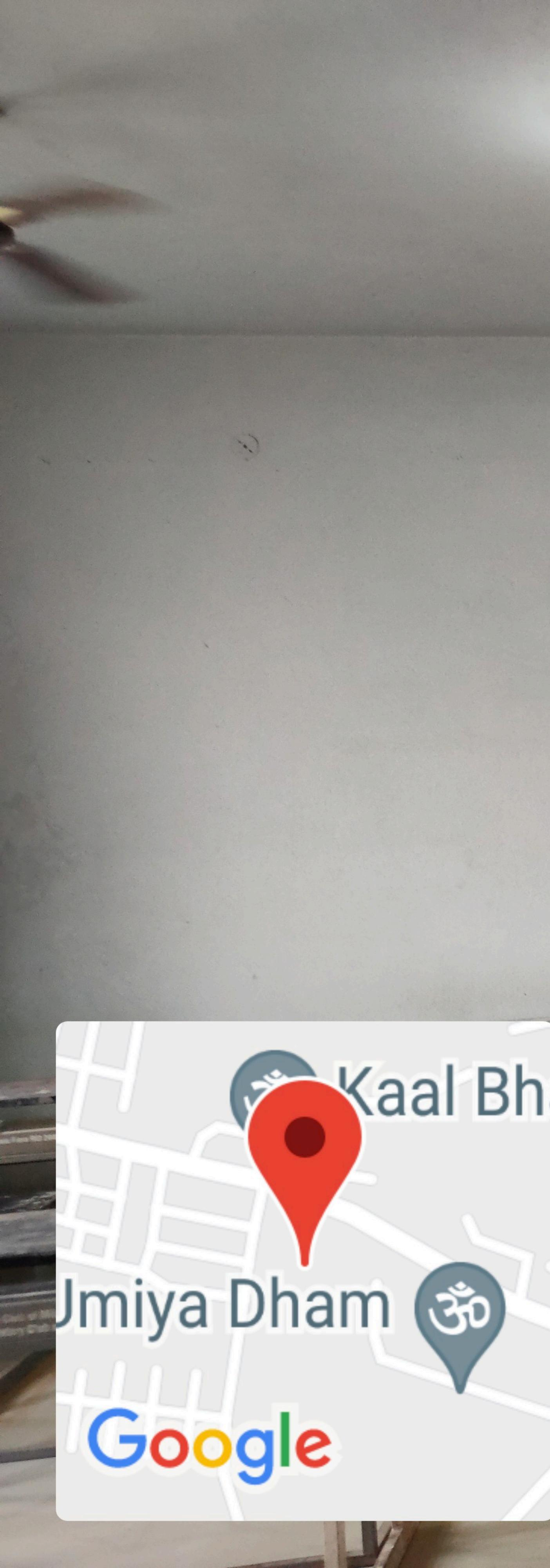
aal Bhai miya Dham 🕉 Google

Indore, Madhya Pradesh, India Umiya Girls College, Rau, Indore, Madhya Pradesh 453332, India Lat 22.640758° Long 75.800299° 03/10/21 10:22 AM





Lat 22.640704° Long 75.800019° 10/10/21 09:23 AM

Kaal Bh Indore, Madhya Pradesh, India JRR2+836, Rau, Indore, Madhya Pradesh 453332, India



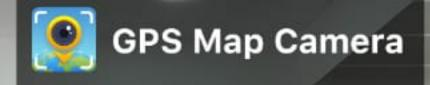


miya Dham 🕉

aal Bhai

Google

Indore, Madhya Pradesh, India Umiya Girls College, Rau, Indore, Madhya Pradesh 453332, India Lat 22.640756° Long 75.8003° 03/10/21 10:22 AM







Indore, Madhy Umiya Girls College India Lat 22.640465° Long 75.799811° 10/10/21 09:25 AM




Indore, Madhya Pradesh, India Umiya Girls College, Rau, Indore, Madhya Pradesh 453332,

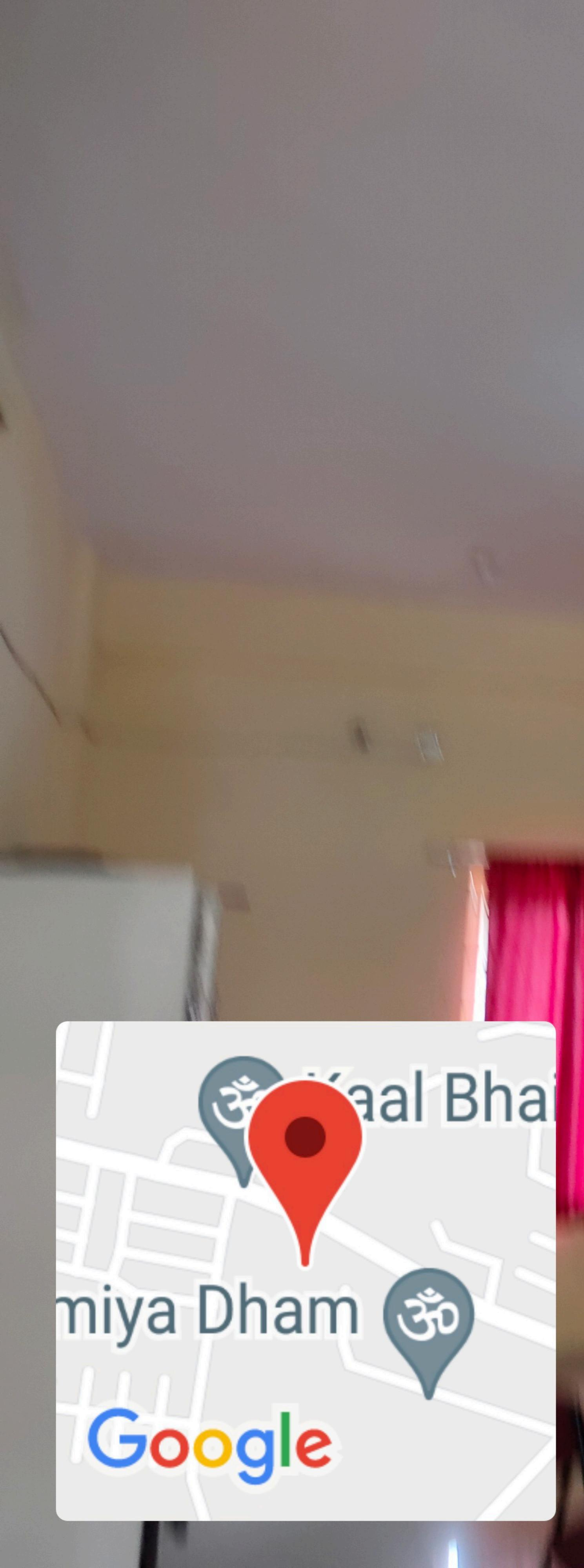




India Lat 22.641266° Long 75.799997° 10/10/21 09:29 AM








Indore, Madh Umiya Girls College India Lat 22.640756° Long 75.800316° 10/10/21 09:31 AM

Indore, Madhya Pradesh, India Umiya Girls College, Rau, Indore, Madhya Pradesh 453332,





Indore, Madhy Umiya Girls College India Lat 22.640761° Long 75.800299° 10/10/21 09:32 AM



Indore, Madhya Pradesh, India Umiya Girls College, Rau, Indore, Madhya Pradesh 453332,








miya Dham 🕉 Google

aal Bha

Indore, Madhya Pradesh, India Umiya Girls College, Rau, Indore, Madhya Pradesh 453332, India Lat 22.640762° Long 75.800306° 10/10/21 09:36 AM



MARK STREET

Indore, Madhy Umiya Girls College India Lat 22.640758° Long 75.800306° 10/10/21 09:36 AM

Indore, Madhya Pradesh, India Umiya Girls College, Rau, Indore, Madhya Pradesh 453332,















